

DETROIT RIVERFRONT CONSERVANCY MVVA TEAM 18 SEPTEMBER 2018

Meeting Agenda

- 1. Welcome
- 2. Input From All Detroiters
- 3. Handout Explanation
- 3. What We Have Been Doing
- 4. Plan Updates
- 5. Breakout Activity and Feedback

HERCOMMUNICATION AND A CONTRACT AND

Spreading the Word

Would your organization benefit from learning more about West Riverfront Park?

We will come to your location and give an informational presentation on the park!

Please see Karen Slaughter-DuPerry or 313 creative to schedule a presentation date and time www.detroitriverfront.org/riverfront/west-riverfront-park

Input from All Detroiters

The DRFC has met with over 30 local organizations and groups since the competition phase of the project.

— Open Streets Detroit on W. Vernor Hwy (Oct 7th)

W.SKEBON

detroitriverfront.org

- Monstrum Workshop with School Children (Oct 15th)
- West Riverfront Park Public Announcement (Oct 17th)
- West Riverfront Park On-site Activation (Oct 20th)
- Next Community Meeting at the Start of Design Development (Jan 2019)

HANDOUT EXPLANATION



What We Heard

UTHERS MAKING IT ERCE 9 ST VER BACK

DETROIT RIVER DAYS (6/22-24)

What We Heard

OPEN STREETS AT ROUGE PARK (8/11)

100



MICHIGAN

West Riverfront Park can offer a safe, universal public space that transcends neighborhood and allows for people from all over the city to commune, gather, and share experiences. A city scaled pubic park should offer prompts for these types of interaction.

YOUTH TRIP TO CHICAGO (9/15)

What We Heard


cken Loans

PUBLIC MEETING 2 (7/17)

What We Have Been Doing

- 1. Additional meetings with Local, State, and Federal Agencies
 - Detroit Buildings, Safety Engineering and Environmental Department (BSEED)
 - Detroit Planning and Development (PDD)
 - Detroit Traffic Engineering (TE)
 - GLWA Wastewater Master Plan Committee
 - Detroit Zoning Appeals Department (ZAD)
- 2. On-site Geotechnical and Environmental Investigations
- 3. Water Quality Monitoring and Hydraulic Modeling
- 4. Completed Site Topographical and Bathymetric Surveys
- 5. Traffic and Transportation Modeling

On-Site Investigations



Plan Updates

SOLUTIONAR

MES BOGGS

CURRENT PLAN (4 MAIN ELEMENTS OF THE PARK)



Performance Hill Great Lawn

PERFORMANCE HILL GREAT LAWN (WHAT WE HEARD JULY 2018)











PERFORMANCE HILL GREAT LAWN









The Sport House

12

The Park House and Plaza

THE PARK HOUSES AND PLAZA (WHAT WE HEARD JULY 2018)



THE PARK HOUSES AND PLAZA (SEPT 2018)



THE PARK HOUSES AND PLAZA



The Cove

Ur

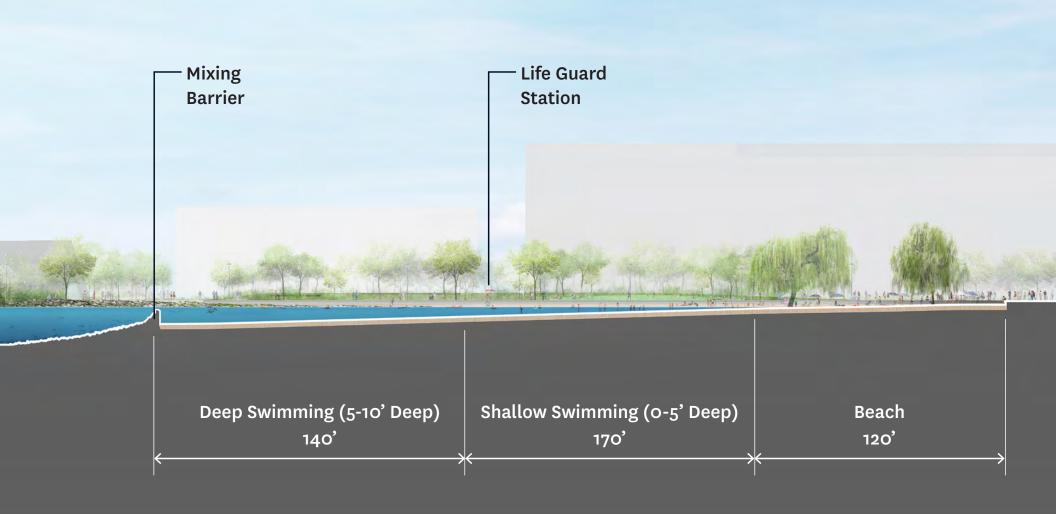
THE COVE (WHAT WE HEARD JULY 2018)



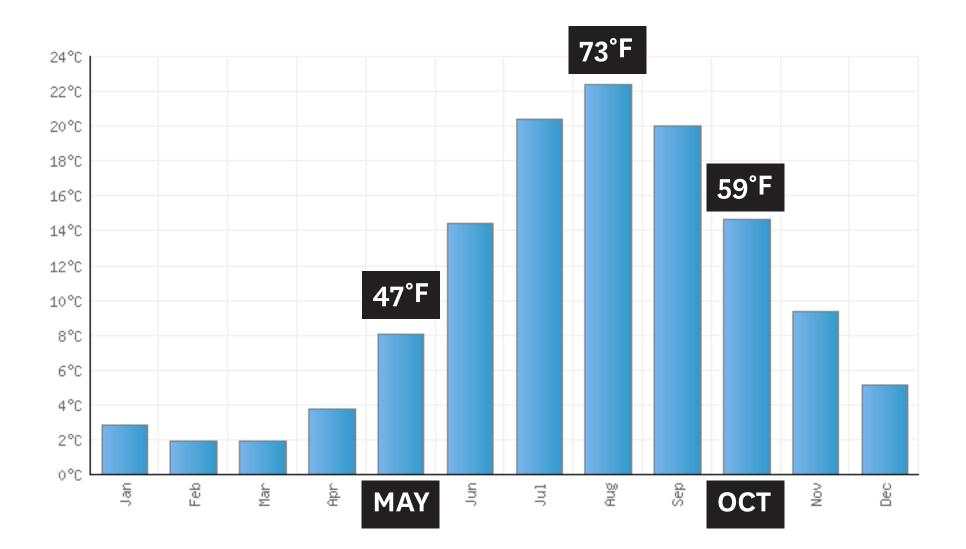
THE COVE (SEPT 2018)



SECTION THROUGH THE COVE



THE COVE (DETROIT RIVER) WATER TEMPERATURES



THE COVE









The Great Lakes Play Garden

THE GREAT LAKES PLAY GARDEN (WHAT WE HEARD JULY 2018)

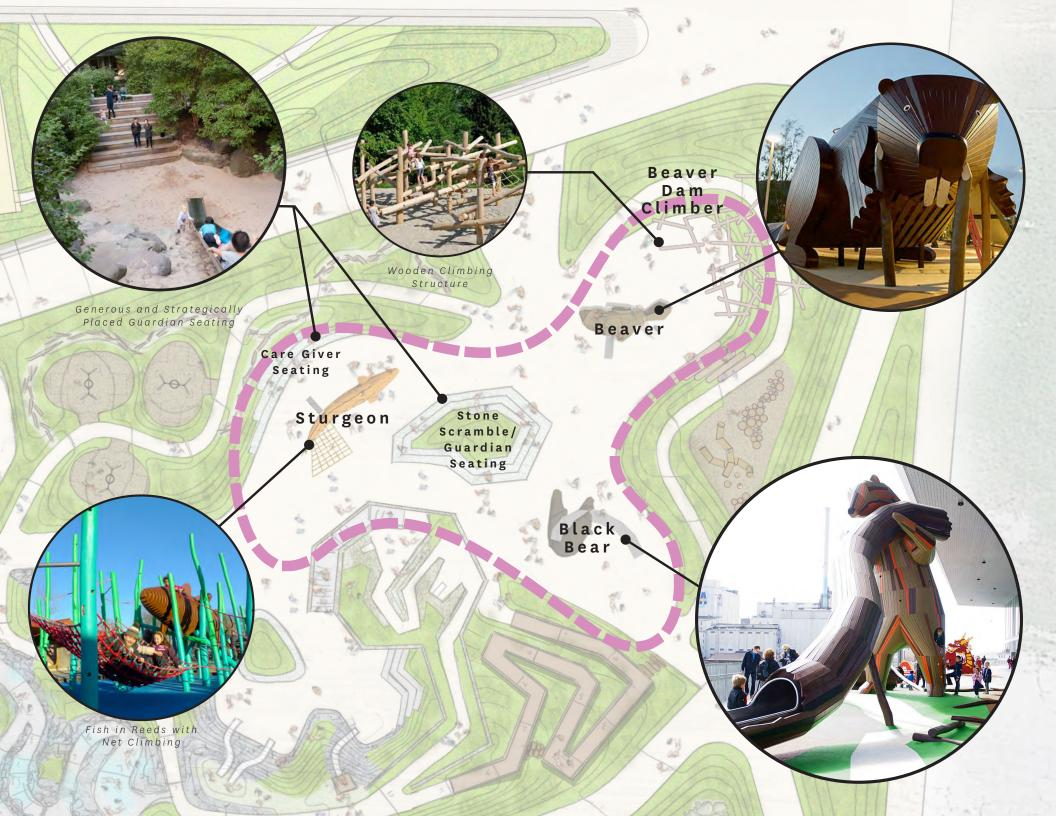


THE GREAT LAKES PLAY GARDEN (SEPT 2018)





THE GREAT LAKES PLAY GARDEN (SEPT 2018)






LARGE SCALE PLAY EQUIPMENT/ANIMALS





EXPLORER'S TRAIL






SLIDE GORGE



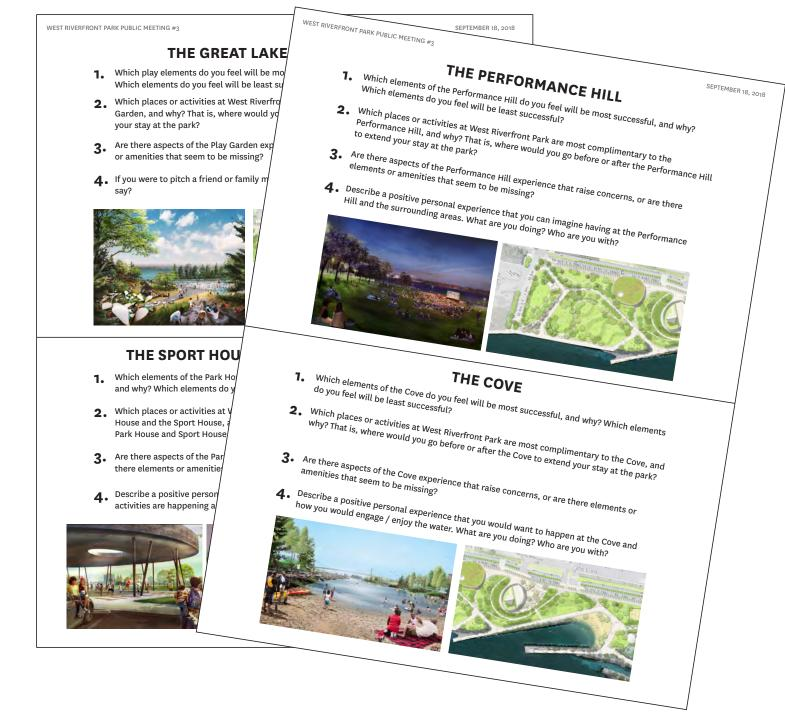


WATER LAB



We would like to hear from you on the development of the four major structuring elements of the park

BREAKOUT ACTIVITY EXAMPLE



Thank You

E MIN

DETROIT RIVERFRONT CONSERVANCY MVVA TEAM 18 SEPTEMBER 2018